DOI: 10.20896/saci.v4i1.196

RESEARCH OPEN ACCESS

Level of Rural Development in Burdwan and Murshidabad Districts, West Bengal: A Comparative Study

Mr. Syfujjaman Tarafder[†] and Dr. Narayan Chandra Jana^l

Abstract

The key purpose of this research is to examine the level of attainment of rural development in the two districts—Burdwan and Murshidabad. The reasons for selecting these two districts stems from the fact that majority of the population of these two districts dwell in rural areas. The concept of rural development is comprehensive. It includes economic development of rural people through the development of productive sectors and employment associated with rural infrastructural development as well human development. Therefore, rural development includes in its domain all the aspects of human development of the rural people. The present Central as well as State Governments have undertaken different policies and plans to bring about positive changes amidst the rural people. In most cases, however, the policies and plans fail to achieve the desired level of changes in the rural areas (Desai, 1991). Although in fewer isolated cases, some success has been achieved, but overall development remains to be reached. This research, based mainly on secondary data aims to investigate the scale of progress in the two districts—Burdwan and Murshidabad of West Bengal, India, in the areas embracing social correlates of rural poverty, basic infrastructure facilities, standard of living and quality of life. The data are analysed with the help of statistical and cartographical analysis.

Key words: Rural Development, Human Development Indicators, Standard of living, Burdwan, Murshidabad, West Bengal, India

Introduction

According to the World Bank, "rural development is a strategy designed to improve the economic and social life of a specific group of people— the rural poor" (Desai, 1991: p.1.1).

The first Prime Minister of India understood the necessity of removing poverty from rural India and therefore, from the first five year plan, the government emphasised on the development of sectors related to rural India — agriculture, rural employment, rural infrastructure, rural housing, financial sector, etc. (Desai, 1991) alongside a long list of policies and programmes evolved during the 69 years of independence. Despite all these policies and programmes, the situation remains deplorable except for some recent

infrastructural developments. Even the conditions of people living below poverty line (BPL) did not change considerably.

From the beginning of the Community Development Programme of the first Five Year Plan to the most recent "Bharat Nirman" programme of the 10th and 11th 5-Year Plans, the approach followed for planning is 'top-down'. In this approach, plans are set by the top-level administration without knowing and sometimes ignoring the regional diversities of India and the actual need of the people at grass-root level. Thus, all the plans of top-down approach have often failed to bring the desired result in the development of villages. Here, West Bengal is no

[†] Assistant Professor in Geography, Gour Mahavidyalaya, Malda, West Bengal, India, Email: soheltfd@gmail.com

¹ Associate Professor & Ex-Head, Department of Geography, The University of Burdwan, Burdwan-713104, West Bengal, India, Email: jana.narayan@gmail.com

^{© 2016} Tarafder and Jana. This is an Open Access article distributed under the terms of the Creative Commons Attribution License (http://creativecommons.org/licenses/by/2.0), which permits unrestricted use, distribution, and reproduction in any medium, provided the original work is properly cited.

exception; rather the situation of the rural poor in the state is perplexing.

Therefore, it remains paramount to examine the status of the rural areas in the districts of West Bengal in terms of economic and social indicators:

- evaluating the implementation of the government schemes and programmes of both the central and the state,
- probing the actual problems of backwardness and failure or success of the schemes and programmes of the governments, and
- assessing the role of the Panchayats in this regard to assess a true developmental approach for all the districts that could be perhaps replicated in other districts of the country.

Here, of course we limit our research to the districts of Burdwan and Murshidabad. While Murshidabad lies in between the latitude $23^{0}43/30^{//}$ and $24^{0}50/20^{//}$ N and longitude $88^{0}46/$ and 87°49'17'/E with Berhampore as the district headquarter, Burdwan extends from 22°56' to 23°53' North latitude and from 86°48' to 88°25' East longitudes with Bardhaman as the district headquarter. According to the Census 2011, in Murshidabad district there are 2210Mouzas (Revenue village), out of which 1886 are inhabited, embracing 254 gram panchayats. The total area of Murshidabad is 5324 sq. km. and a home to a total population of 7103807 out of which 80.28% is rural. In Burdwan, there are 2529 Mouzas (Revenue villages), out of which 2438 are inhabited and 277-gram panchayats covering a total area of 7074 sq. km with a total population of 7723673, out of which 60.13% is rural.

The paper begins with a review of literature. This follows a discussion of rationale for the selection of the study area, while highlighting the objectives of the study. It then goes on to discuss the indicators—rural economy and poverty, human development indicators, basic infrastructure facilities, standard of living and quality of life. Finally, combining all the indicators of development, composite scores are calculated in order to compare the levels of

rural development between the two districts of Burdwan and Murshidabad.

Review of Literature

The phrase 'rural development' is widely used among the administrators, policy makers and academicians. Notwithstanding, Visva-Bharati University was built by Nobel Laureate Rabindranath Tagore built with an aim to reconstruct the village of Sriniketan, located at a distance of 3-km from Santiniketan to transform it into a village of "self-reliant and selfacquainted respectful, with the cultural traditions with their own country competent to make an efficient use of modern resources for the improvement of their physical, intellectual and economic conditions" (Sinha, 2016: p.02). In addition, the Gandhian model of development could provide solutions to the rural problems which are linked to the basic needs of the people—'Annna (livelihood), 'Akshar' (literacy), 'Arogya' (health) 'Acharan' (moral value). Against backdrops, the present Central as well as State Governments has undertaken different policies and plans to bring about positive changes amidst the rural people. Nonetheless, it remains well documented that from the days of pre independence until now, a number of different flagship programmes and schemes have been undertaken targeting different sectors of rural economy (Singh, 2014). For examples, Jawahar Rozgar Yojana (JRY) now Jawahar Gram Samriddhi Yojana (JGSY), Integrated Rural (IRDP) Development **Programme** now Swarnajayanti Gram Swarozgar Yojana (SGSY), Indira Awas Yojana (IAY), Pradhan Mantri Gram (PMGSY), Sadak Yojana National Rural Livelihood Mission (NRLM), National Rural Employment Guarantee Act (NREGA) now Mahatma Gandhi National Rural Employment Guarantee Act (MGNREGA), etc. (Bhattacharyya et al., 2011; Bhattacharyya and Vauquline, 2013; Fraser, 2015; Goswami and Bhattacharyya, 2014; Sudarshan, 2011; Singh, 2014) for improving the conditions of the rural people. Community Development Programme (CDP) that started in October 1952 was the first and largescale programme towards rural development by the Government of India (Planning Commission, Gol; Desai, 1991; Singh, 2014). The CDP adopted systematic integrated approach to development with a hierarchy of village-level workers and block-level workers drawn from various fields to enrich rural life. Nehru viewed community development as the way to involve the village people in building a new India (Singh, 2014). 5000 National Extension Service (NES) blocks were created under CDP by the end of second five year plan (Desai, 1991). Main objective was to secure the total development of the material and human resources of rural areas (Singh, 2014). Third five-year plan was characterised by a series of developmental schemes through allocations under the NES programme. This was succeeded by Small Farmers Development Agencies, Marginal Farmers Development Agencies, Cash Schemes for Rural Employment, Food for Work Programme, Drought prone Area Programme and Desert Development Programmes in the early and late seventies (Desai, 1991; Singh, 2014).

In order to alleviate people from acute forms of poverty, anti-poverty strategies were adopted in the sixth five year plan as the theory of *trickle down benefits* (the spill-over mechanism or spread effect which means unrolling of development towards the periphery from the growth centre) for general development, but failed to accrue success (Desai, 1991).

In 1960-61, in order to transform the rural areas and to increase the production of food crops, Intensive Agricultural District Programme was undertaken following Intensive Agricultural Area Programme (Planning Commission, Government of India). To achieve this, HYV seeds were adopted and the farmers were trained under Farmers' Training and Education Programme in 1964. To develop village industries, Village Industries Programme was launched in 1964 followed by Village Artisans' Programme in 1970-71. One thing should be stated here that the Government of India formed All India Khadi and Village Industries Board in 1953 (Basu et al., 1995). Rural Link Road Programme was launched in the late 1970s to develop its transport and communication system.

Minimum Needs Programme (MNP) was launched in the Fifth Five Year Plan to provide public services, facilities and amenities to the rural people who remain in a disadvantageous position than their urban counterparts (Singh, 2014).

To increase the income of the rural poor, National Rural Employment Programme and Rural Landless *Employment* Guarantee Programme was taken in the sixth plan (1980-1985). In 1989, these two were merged into a single Jawahar Rozgar Yojana (Desai, 1991; Planning Commission, Gol; Singh, 2014). Indira Awas Yojana was launched in the seventh plan (1985-1990) to provide house to houseless and the poor. Pradhan Mantri Gram Sadak Yojana is an important programme for upgrading rural roads to an all-weather road in order to reduce communication gap (Singh, 2014) which was later integrated with the most comprehensive rural development programme in the tenth (2002-2007) and eleventh plan (2007-2012) periods is "Bharat Nirman" basically to develop basic five components of rural infrastructure like electricity, road, drinking water, telephone, irrigation and housing (Singh, 2014). In addition, Sarva Shiksha Abhiyan (Education for all)and then the Right to Education Act enacted on 4 August 2009 making education free and compulsory for children aged 6-14 years, and as mentioned above Mahatma Gandhi National Rural Employment Guarantee Act, 2006 a pro poor scheme for providing employment for work seeking rural poor are the recent programmes. In West Bengal, "Operation Barga" (Land Reform Programme of the Government of West Bengal in order to provide land to the landless poor people to arrest poverty, launched in the year, 1977) was a successful programme massive and providing land to land less by land ceiling (De and Jana, 1997), yet poverty refuses to die. However, as stated elsewhere, all these programmes are implemented using top-down approaches.

Hence, due to lack of robust bottom up approaches the desired level of development fails to be achieved. Until now, most of the programmes are taken centrally and imposed over diversified rural areas. Another problem is about implementing bodies and agencies, where massive level of corruption have surfaced and free flow of government aids are being hampered.

To achieve development of the rural people, infrastructure development is mandatory (Srinivasan, 2010). Infrastructure consists of both physical and social components such as basic education, primary health and a pollution free ambience always taking precedence over the physical infrastructure (Srinivasan, 2010). Social infrastructure can never be securely built if physical infrastructure such as sound roads, sanitations, employment sectors remain weak (Malyadri, 2010; Srinivasan, 2010). Srinivasan (2010) emphasised on the need of rural infrastructure development for effective enhancement of rural livings and he mentioned the government initiatives with an account of target and achievements. The need of rural road connectivity as a stimulant for rural poverty reduction (Yadav, 2010). Roads have direct links with the rural development and poverty has a strong link with isolation (Yadav, 2010). Transport is important for building the human capital of the poor by facilitating access to social services such as health, education, clean water and basic administrative services (Malyadri, 2010; Yadav, 2010). The valuable findings of Malyadri (2010) in his paper entitled "Rural Infrastructure: **Engine** for An Poverty Mitigation" is the demand-supply gap and several critical implementation issues. He stressed upon the drawbacks of top down approach of most Indian rural developmental programmes.

Bhattacharaya (2011) successfully applied Principal Component Analysis (PCA) techniques to find out social factors that are related to rural poverty as well as social indicators to derive policy suggestion so that social indicators could be targeted to reduce poverty. She used three indices—social deprivation index, infrastructural availability index and health availability index and correlated them with poverty to examine the most important one and found health as the most important determining factor of rural poverty (Bhattacharaya, 2011). Here, we argue

that the corporate sectors (both private and public companies) have their own social responsibilities to uplift poor rural and downtrodden people to lift out of poverty as an ethical way of giving back to the society. Nonetheless, it remains a part of their business model (Pradhan et al., 2010). Chakrobarty (2010) made a valuable research on the 'Chitrakoot Project', Madhya Pradesh where Deendayal Research Institute (DRI), an NGO, have improved poor rural people's lives by increasing their irrigated area and the water level covering 500 villages. Here, farmer's family income increased manifold by implementing watershed management schemes, agro forestry, local level seed production, etc. In addition, the project also took initiatives to enhancing farmers' skill by active training on farming, marketing of agricultural products, packaging, etc. and forming Self Help Groups (SHGs). Therefore, we argue that Chitrakoot Project is a comprehensive rural development project, which can perhaps be successfully implemented as a development model in other parts of India (Chakrobarty, 2010) including West Bengal and of course the study areas, that is, Burdwan and Murshidabad.

Very little research on different issues of rural development of Murshidabad and Burdwan are found—for instance, Kundu (2012) argued that Murshidabad district faces immense labour out migration, which has serious negative impacts on its agriculture, industry, construction, transport and communication. The worst affected sector is agriculture (Kundu, 2012). Kundu (2012) goes on to show that wage pattern (having highest coefficient value in logistic regression model) is the most important push factor to push rural people to migrate. Similarly, Mukherjee et al., (2012) provides a valuable study on SHGs in the district on a sample basis under the scheme of SGSY and investigate the functioning of the SHGs. Most of the SHGs failed to achieve the goal set by SGSY scheme in the district as most of the SHGs work in mid-day meal scheme, etc. and have failed to increase their family earnings. Another important finding of this study is that the SGSY scheme does not attract the poorest family members and

thereby, failed to achieve the SGSY goals (Mukherjee et al., 2012).

These studies are however, piecemeal types and based on small samples. There is a research gap of conducting comprehensive study in these two districts following regional approach. Hence, we attempt for a comprehensive analysis of the issues of rural development—rural infrastructure (physical as well as socio-cultural) including poverty, unemployment, illiteracy, agricultural development and rural tourism. In other words, the current research aims at examining the extent of rural development in the realms of rural poverty, basic infrastructure facilities, standard of living and the quality of life in the districts of Murshidabad and Burdwan, West Bengal.

Rationale for Selection of the Study Area

Burdwan and Murshidabad are two districts in West Bengal where most of the population lives in rural areas. However, in terms of general development Burdwan ranks higher than Murshidabad. Burdwan is more developed agriculturally in the government reports than Murshidabad. Burdwan is also developed industrially. The eastern part of the district is enriched in alluvial soil of the River Bhagirathi (one of the minor streams of the River Ganges) and Damodor River (a tributary to the River Bhagirathi) and is one of the most productive agricultural regions in West Bengal. The western part of the district is rich in coal and other mineral resources. This is part highly industrialised and contains various factories based on iron and steel processing, as well as many cement factories. Durgapur, Burnpur, and Kulti are in the western part of the district. It also contains power plants at Durgapur Dishergarh. On the contrary, Murshidabad district is agro-based. Most of the people here depend on agriculture and allied activities for their livelihood. The district is backward industrially among the districts of West Bengal. No large-scale industry is there except for Sagardighi and Farakka thermal power plant and cement plant at Sagardighi. There are some small-scale industries—food processing, jute and silk textile, brick construction, handloom, bidi (Indian smoking stick) making, electrical, light engineering, handicrafts, cement, etc. are present in the district.

In the *Human Development Report of West Bengal, 2004* published by the UNDP, ranked fifth and Murshidabad ranked 15th out of the 19 districts in terms of Human Development Index (HDI) of the State. The overall health condition of the Burdwan is above Murshidabad and the state's average. The most frustrating feature of both the districts is Income Index, which is 0.29 for Murshidabad and 0.47 for Burdwan. In Gender Development Index (GDI), Burdwan ranks 7thand Murshidabad ranks 16th (HDR of WB, 2004).

Keeping the contrasting socio-economic conditions of both the districts in backdrop, we attempt for a comparative study of the levels of attainment of rural development.

Objectives of the Study

The objectives of the present study are:

- To examine the levels of attainment of development in the two districts in terms of different socio-economic indicators of rural areas.
- To analyse contribution of different socio-economic indicators towards rural development.
- To suggest measures to improve the indicators those are weak in the districts.

DOI: 10.20896/saci.v4i1.196

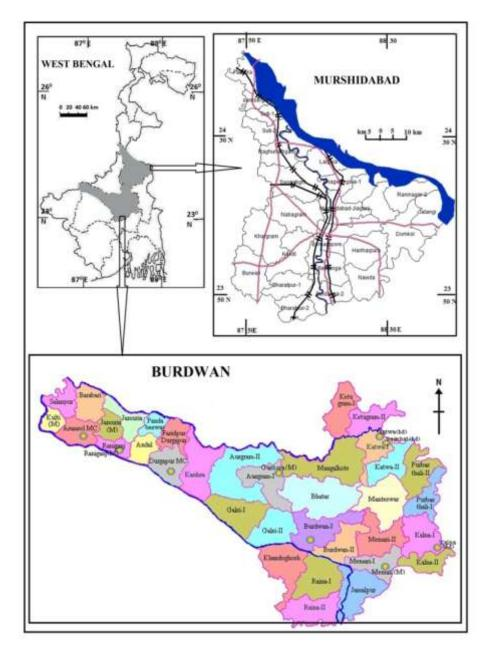


Figure 1: Location Map (Source: Authors)

Sources of Data and Methods of Analysis

The study is based on secondary sources of data. These are the District Statistical Handbooks (DSHB), District Census Handbooks, Census Tables, Human Development Report of West Bengal and Burdwan, District Level Household Facility Survey (DLHFS) Reports, Economic Review of West Bengal, Report of the Directorate of Agriculture, etc. and other government and non-government reports.

Besides, websites of the respective district are also visited for relevance information.

Different statistical techniques—mean, standard deviation including composite score of development indices have been used to examine and compare the frame of development. Here, we try to analyse the conditions of rural development in the two districts based on 15 indicators (Table 1) falling under four major headings—rural economy and

poverty, human development indicators, basic infrastructure facilities, standard of living and quality of life. After the individual data based analysis, we combined all the 15 indicators (Table 1) to retrieve composite scores in order to compare the levels of rural development between the two districts of Burdwan and Murshidabad and to do so, five more districts—Purulia, Hoogly, North 24 Paraganas, Coochbihar

and Malda are chosen randomly and the Composite Indices are calculated for each district. From the Composite Indices, an average is calculated as the representative Composite Index for the seven districts. Based on the representative Composite Index, percentages of Composite Indices are calculated for each of the seven districts (Tables 2 and 3).

Composite Index (C. I.) =
$$\frac{-b\text{Wi1} * \text{X1} + \text{Wi2} * \text{X...Wi15} * \text{X15}}{\text{Wi1} + \text{Wi2} + \cdots + \text{Wi15}}$$

Discussions

The indicators across the sectors constitute the frame of analysis.

Rural Economy

In both the districts, rural economy is based primarily on agriculture. Therefore, it is obvious to know the condition of agriculture of both the districts. According to the HDR of West Bengal 2004, cropping intensity of Murshidabad is slightly higher than Burdwan (Figure 2; Table 1), because the soils in Burdwan district do not permit to grow multiple crops in a year in the same field. However, for Murshidabad, the situation is quite better as the large tract of Bagri

in the eastern part of Bhagirathi has fertile alluvial soil, which helps growing multiple crops. In case of consumption of fertiliser, Burdwan shows higher consumption although growth is negligible (Figure 3; Table 1) but decreased in the year 2010-11 for both the districts.

The wage rate shows that Burdwan stands in a better position in terms of agricultural wages (Figure 4; Table 1). In terms of percentage of area, irrigated Burdwan overtakes Murshidabad (Table 1). Increasing wages directly influence upon income and consumption, which has already been stated above and higher in case of Burdwan. Due to low wages, the percentage of migrating labour is higher in Murshidabad (Kundu, 2012).

Tarafder and Jana. Space and Culture, India 2016, 4:1 DOI: 10.20896/saci.v4i1.196

Calcula	tion of Composite Indices—Table: 1							
SL no.	Indicators of Development	Burdwan	Murshidabad	Purulia	Hooghly	N 24 Pgs	Coochbihar	Malda
1	Cropping intensity	184	245	123	246	201	220	186
2	Consumption of fertilisers per hectare (kg)	219.47	135.14	33.51	268.88	142.69	70.20	201.53
3	Agricultural wages	79	69	59	84	78	70	75
4	Percentage of area irrigated, 2005-06	38.54	21.82	21.88	60.03	31.40	20.79	28.51
5	Rural Work participation rate (male), 2001	56.6	51.3	52.9	57.7	54.1	55.1	52.7
6	Rural Work participation rate in % (female), 2001	20	14.7	39.2	18.9	12	23.3	29.6
7	Rural literacy (%), 2011	73.39	66.27	63.75	79.22	78.11	73.87	60.42
8	Rural households availing banking services (%), 2001	33.16	22.18	27.37	32.57	28.22	15.88	23.97
9	Percentage of villages having sub centres	50.0	43.2	28.9	27.3	43.5	42.2	30.4
10	Rural per capita consumption (₹), 2000	501.58	385.69	280.15	486.9	550.84	466.43	428.67
11	Percentage of families living pukka houses, 2005	61.25	58.24	56.42	70	55.66	46.58	61.63
12	Percentage of Rural households with toilet facilities, 2001	26.97	17.97	4.37	38.15	53.44	23.37	16.03
13	Percentage of Surfaced road to	65.4	46.62	39.76	42.21	59.27	19.78	39.68
	total roads, 2005-06							
14	Proportion of rural households	92.72	97.76	33.99	98.47	97.96	83.76	84.7
	using safe sources of drinking water, 2001							
15	Percentage of Mouza electrified, 2007	99	97.2	86.2	100	99.6	98.2	97.7

Table: 2															
Indicators	1	2	3	4	5	6	7	8	9	10	11	12	13	14	15
Total	1405	1071.42	514	222.97	380.4	157.7	495.03	183.35	265.5	3100.26	409.78	180.3	311.82	589.36	677.9
Mean	2007	153.06	73.42	31.852	54.342	22.528	70.718	86.663	37.928	442.89	58.54	25.757	44.545	84.194	96.84
Standard Deviation	42.66	83.42	8.22	13.97	2.27	9.31	7.28	6.08	8.88	89.01	7.12	16.02	14.63	22.99	4.799
Weightage (SD/Mean)	4.71	1.83	8.93	2.28	23.89	2.42	9.71	14.24	4.27	4.97	8.22	1.61	3.04	3.66	20.18

Table: 3										
Districts	Burdwan	Murshidabad	Purulia	Hooghly	North 24 Paraganas	Coochbihar	Malda			
Composite Index	91.57	82.12	66.31	95.44	91.92	82.63	82.79			
∑C.I.				592	2.83					
Mean C.I.	84.69									
% of C.I.	108	97	78	113	108	98	98			

Tarafder and Jana. Space and Culture, India 2016, 4:1

DOI: 10.20896/saci.v4i1.196

Demographic Indicators

Rural sex ratio (sex ratio as per Census of India refers to number of females per 1000 males) is low in both the districts. In 2001 Census, Murshidabad remains in better position than Burdwan in terms of sex ratio. In 2011, both the districts have similar, that is, low sex ratio. This is the sign of overall backwardness of rural people. Rural literacy rate of Burdwan (73.39%) is higher than Murshidabad (66.27%). The increase of rural literacy rate is slightly higher in Murshidabad (15%) than Burdwan (8%) from 2001 to 2011 (Figure 5; Table 1).

Human Development Indicators

Per capita income is higher in Burdwan than Murshidabad (Figure 6) (HDR, 2004). In terms of per capita food grains production also, Burdwan overtakes Murshidabad (Figure 7). Position of Burdwan has remained higher for last ten years when compared to Murshidabad. As a result, rank in the per capita domestic product (1999-2000), Burdwan holds third position, while Murshidabad ranks 15th. Overall, the rural per capita consumption is higher in Burdwan than in Murshidabad (Table 1). In the rural areas too, per capita consumption in Burdwan is ₹ 501.58 whereas in Murshidabad it is ₹ 385.69.

Rural poverty ratio is much higher in Murshidabad than Burdwan (Figure 9). In terms of human poverty index, 2001 too, Murshidabad shows higher index value (Figure 10).

However, as anticipated, health situation in the rural areas of the two districts are poor. Health facilities are not available in every village in both the districts. Only 6-7% villages have Primary Health Centres (PHCs) and only 15-18% villages have doctor facilities. Here, the situation of Burdwan is quite better than Murshidabad. Not all villages have Accredited Social Health Activists (ASHA). Only the *Anganwadi* workers (village level health worker engaged in caring mother and child) are present in 100% villages in the Murshidabad district and 90% in Burdwan district.

Altogether, 22 rural hospitals in Burdwan district remain scattered in all the five sub-divisions. In Murshidabad district, there are 17 rural hospitals scattered over in the four sub-Divisions. Number of beds per lakh population is higher in Burdwan district than in Murshidabad. In Burdwan, it is 96 whereas in Murshidabad it is only 42 (Figure 8).

The condition of house in rural areas is very poor. About 50% rural people in Murshidabad and 40% in Burdwan live in kuchha (earthen) houses (Figures 11). Only 34.5% people of Murshidabad and 41.23% people of Burdwan live in houses with good condition (Figures 12). Extreme forms of poverty are the key reasons this. The situation of Burdwan comparatively better. In terms of toilet facilities, although there is an increase in percentages, many rural households in the two districts still lack toilet facilities. In 1991, only 15.32% and 8.36% households had toilets in Burdwan and Murshidabad respectively, which increased to almost double in 2001; currently, about 82% households Murshidabad 73% in and households in Burdwan have toilets (Figure 14).

Rural Infrastructure

The most important basic infrastructure in rural areas is road network. There are different types of rural roads under different government organisations such as village roads under panchayat, roads under 'Panchayat Samity' (block-level local Government), roads under Public Works Department (PWD), roads under Zilla Parisad (district-level local government) PMGSY (Pradhan Mantri Gram Sadak Yojana: Prime Minister's rural road development programme), etc. Surfaced all weather road is desirable for better transport communication. The length of roads maintained by different government authorities' show more surfaced road in Burdwan than in Murshidabad (Figure 15). It is also an indicator of unequal rural development in the two districts.

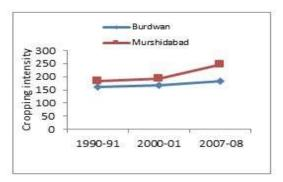


Figure 2: Cropping Intensity

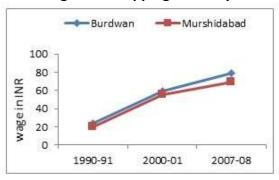


Figure 4: Agricultural Wage Rate for Male Field Labourers respective to Total Population

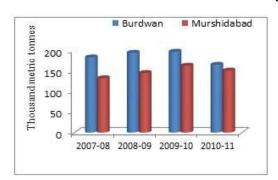


Figure 3: Consumption of Fertilisers

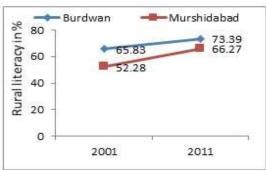


Figure 5: Rural Literacy Rate

Source—Figures 2-5: Economic Review of West Bengal, 2011-2012



Figure 6: Per Capita Income in Rupees Figure 7: Per capita Source—Figures 6 and 7: Economic Review of West Bengal, 2011-12

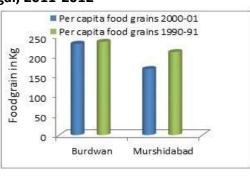


Figure 7: Per capita Food-grain Production

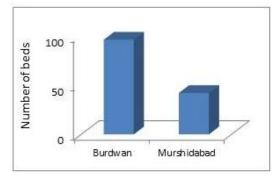


Figure 8: Number of Beds per 100,000 of population

Source: National Health Mission, Ministry of Health & Family Welfare, Government of India, http://nrhm.gov.in/nrhm-in-state/state-wise-information/west-bengal.html

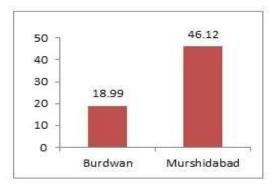


Figure 9: Rural Poverty Ratio (in percentage)
Source: Human Development Profiles of
Government of West Bengal, 2007

and DSHB of Burdwan and Murshidabad, 2012

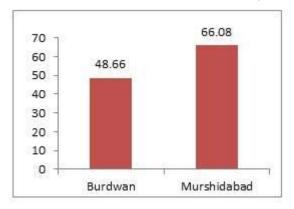


Figure 10: Human Poverty Index, 2001
Source: Human Development Profiles of
Government of West Bengal, 2007

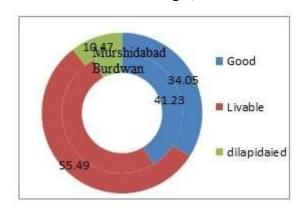


Figure 12: Percentage of Rural Households
Living in Houses by Types, 2001
Source: Census of India, 2001

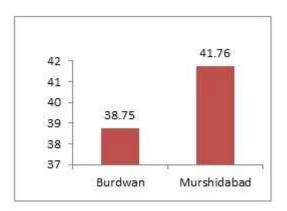


Figure 11: Percentage of Families Living in Kuchha (earthen) Houses
Source: DLHFS-3, 2010

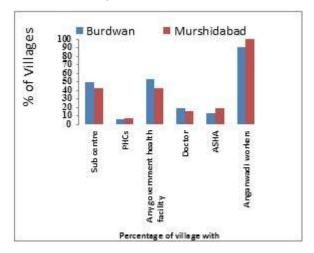


Figure 13: Percentage of Villages with Health Infrastructures
Source: DLHFS of WB, 2007

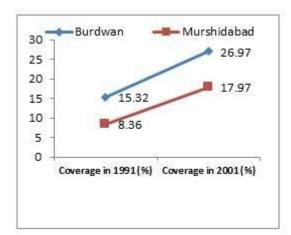


Figure 14: Percentage of Rural Households with Toilet Facilities, Source: Census of India, 2001

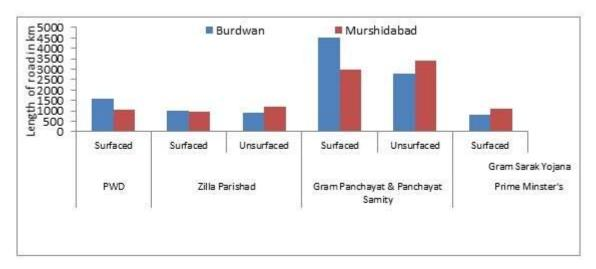


Figure 15: Roads under Different Authorities, Sources: DSHB, 2011 and 2012

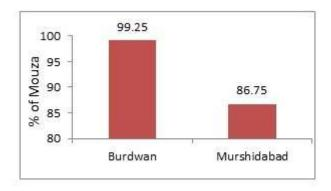


Figure 16: Percentage of *Mouzas* having Drinking Water Facilities, Sources: DSHB, 2011 and 2012

Power condition of Burdwan is good as it has 100% villages with electricity connection but in Murshidabad, the connection figure stands at 86%.

The percentage of rural households having bank accounts and availing banking services are meagre. In other words, about 70% rural people do not have banking services. The overall situation of rural Murshidabad remains appalling with — only 22% of people avail banking service whereas in Burdwan, it is about 33%. Poor banking service is because of their low economic status and social backwardness. Besides, the people are unaware about the services provided by the banks. Another reason is the lack of sufficient branches of banks in

remote rural areas. For Scheduled Caste (SC), 13% for Murshidabad and 27% for Burdwan and Scheduled Tribe (ST), 1.28% for

Murshidabad and 6.34% for Burdwan, populations,¹ the situation is far more dismal.

In 15% of villages of the Murshidabad district, there are no facilities for drinking water. Even there is a block level variation in the drinking water facility within the district. In Burdwan district, almost all the villages have drinking water facility (see, Figure 16).

Analysis

From the composite scores (Table 2 and 3) of seven selected districts, Murshidabad is in sixth position, just above the Puruliya district, whose

recognises respectively Scheduled Castes and Scheduled Tribes as disadvantaged and marginalised affirming empowerment (Bhattacharyya, 2009; 2013).

¹Scheduled Castes and Scheduled Tribe populations are indigenous peoples of India. Clause (1) of article 341 and clause (1) of article 342 of the Constitution of India

situation is worst. On the other hand, Burdwan occupies second position jointly with North 24 Parganas, just after Hooghly, whose situation is relatively better. The score of Murshidabad is 82.12, which are below the average value of 84.69 of the seven districts. On the other hand, score of Burdwan is 91.57, which is far above the average score. Therefore, in terms of rural development, though, both the districts are lagging behind, the condition of Murshidabad is relatively worse. Despite several schemes of the Central Government, net progress in rural development has not been attained at the desired level.

Interventions Required

Although rural Burdwan is comparatively in better condition than Murshidabad but rural areas in both the districts underdeveloped. We urge for a bottom-up approach of development for both the districts, as there are many shortcomings in the infrastructures. Income is not sufficient for leading a comfortable life in both the districts. Households having toilet facilities increased for both the districts but still more requires to be done. In both the districts, health infrastructure facility is poor. Few percentages of rural people in both the districts enjoy banking services. Only ray of hope is that electricity has reached in almost every village.

Based on our research findings, we again reiterate that more emphasis is to be given on the development of infrastructures, which consists of physical and social components (Srinivasan, 2010). Sanitation facility, sound road, power, telecommunication are physical infrastructures and basic education, primary health, and pollution free ambience are social infrastructure. These infrastructures increase access to the rural people, lack of which limits the opportunities that people have to improve and sustain their social and economic well-being (Malayadri, 2010). Of course, proper development of infrastructure in rural areas improves rural economy and quality of life (Kumar, 2006).

Road is the lifeline in the rural areas and a basic infrastructure (Sharma, 2003) that play pivotal

role in reducing the spatial disparities. Road network has triggered off a number of infrastructural improvements in the rural areas (Samanta, 2013). Rural poverty can be removed by improving rural roads (Yadav, 2010). Central and state as well as local Governments have important roles to develop this infrastructure. Presently, PMGSY is playing important role in constructing all weather roads in the villages but until now, the target of cent percent coverage remains unreached. Besides, the periodic maintenance of the roads is very important for long term socio-economic benefit (Hettige, 2006). In addition to these measures, agro-based industries in Burdwan and tourism in Murshidabad are specially suggested for boosting up the rural development. It may be mentioned in this context that there are many places of tourist attractions in Murshidabad and a considerable number of tourists used to visit this district every year (Tarafder and Jana, 2012). All these can be made possible only through the efficiency of administrative machineries at different levels and appropriate people's participation in the decision-making process for rural development.

References

Bhattacharaya, R. (2011). Social Correlates of Rural Poverty: Regional Distribution and Effects. *Practising Geographer*, 15 (2), 118-140.

Bhattacharyya, R., Vauquline, P. and Singh, S. (2011). Towards a Socially Sustainable India: An Analysis of National Rural Employment Guarantee Scheme, 2006. In S.K. Singh, Raj Kumar, H.P. Mathur, N.B. Singh and V.K. Kumra (eds). *Energy Resources, Alternative Search and Sustainable Development*, New Delhi: Shree Publishers, 73-88, ISBN: 978-81-8329-395-2

Bhattacharyya, R. and Vauquline, P. (2013). A Mirage or a Rural Life Line?: Analysing the Impact of Mahatma Gandhi Rural Employment Guarantee Act on Women Beneficiaries of Assam, *Space and Culture, India*, 1(1), 83-101, DOI: http://dx.doi.org/10.20896/saci.v1i1.10 (ISSN: 2052-8396).

Bhattacharyya, R. (2009). Examining the Changing Status and Role of Middle Class

Assamese Women: Lessons from the Lives of University Students, PhD thesis, Newcastle University, UK.

Bhattacharyya, R. (2013). *Are We Empowered? Stories of Young Indian Working Women*, Saarbrücken, Germany: Lap Lambert Academic Publishing, ISBN: 978-3-659-20580-4.

Chakraborty, P. (2010). Sustainable Rural Development: The Experience of Chitrakoot Project, Madhya Pradesh. *Practising Geographer*, 14(2), 132-139.

Census Info India 2011

(http://www.devinfolive.info/censusinfodashbo ard/website/index.php/pages/source_lighting/t otal/electricity/IND)

De, N. K. and N. C. Jana (1997). *The Land: Multifaceted Appraisal and Management*, Sribhumi Publishing Company, Calcutta, 312-325.

Desai, V. (1991). Fundamentals of Rural Development: A Systems Approach. Delhi: Himalaya Publishing House, 1.1-1.3.

Fraser, N. (2015). Social Security through Guaranteed Employment, *Social Policy & Administration: An International Journal of Policy and Research*, 49 (6), 679-694, DOI: 10.1111/spol.12164

Goswami, C. and Bhattacharyya, M. (2014). Rural Non-Farm Employment in Assam: Trends and Issues, *Journal Space and Culture, India*, 2 (1), 14-23, DOI:

http://dx.doi.org/10.20896/saci.v2il.38

Government of West Bengal, (2004). West Bengal Human Development Report 2004, Development and Planning Department, GoWB, Kolkata.

Hettige, H. (2006). When do Rural Roads Benefits the Poor and How? An Indepth Analysis based on Case-studies, Asian Development Bank, Philippines, 34.

Kumar, P. (2006). Rural Infrastructure: Thrust Area in Rural Development, *Kurukshetra*, Ministry of Rural Development, Government of India, 17. Kundu, S. (2012).Impact of Rural Labour Outmigration on Availability of Labour-force at Source Area: An Opinion Survey in the block of Dumkal, in Murshidabad district, West Bengal, *International Journal of Social Science*, 1, (2), 204.

Malayadri, P. (2010). Rural Infrastructure: An Engine for Poverty Mitigation. In *Kurukshetra*, Ministry of Rural Development, Government of India, 16-17.

Planning Commission, Five Year Plans, Government of India Retrieved from: http://planningcommission.nic.in/plans/planrel /fiveyr/welcome.html

Pradhan, S. and A. Ranjan (2010). Corporate Social Responsibility in Rural Development: Evidences from India. *School of Doctoral Studies* (EU) Journal.

Samanta, G. (2003). Transport Network and Rural Development in Burdwan District, West Bengal. In B. C. Vaidya (eds.) *Geography of Transport and Development in India*. New Delhi: Concept Publication, 427.

Sharma, S. C., D. N. Tripathi and D. P. Mishra. (2003). The Geographical Study of Transport Network in Amethi Taluk of Uttar Pradesh, In B. C. Vaidya (eds.) *Geography of Transport and Development in India*. New Delhi: Concept Publication, 450.

Sinha, D. (2016). Tagore and Rural Reconstruction: A Synergy and Implications for Modern Professional Social work Practice, *Muse India*, Issue 65, Jan-Feb.02.

Srinivasan, G. (2010). Need for Rural Infrastructure Development. In *Kurukshetra*, Ministry of Rural Development, Government of India of India, 10.

Singh, K. (2014). Rural Development: Principles, Policies and Management, Sage India, 178-242.

Sudarshan, R.M. (2011). India's National Rural Employment Guarantee Act: Women's Participation and Impacts in Himachal Pradesh, Kerala and Rajasthan, CSP Research Report, 06, Institute of Development Studies and Centre for Social Protection. Retrieved from:

http://www.ids.ac.uk/files/dmfile/ResearchReport06FIN AL.pdf

Tarafder, S. and Jana, N. C. (2012). Assessment of Tourism Potential in Murshidabad District, West Bengal, *Eastern Geographer*, XVIII (1), 132.

Yadav, K. K. (2010). Road Connectivity as a Stimulant for Rural Poverty Reduction. *Kurukshetra,* Ministry of Rural Development Government of India, 13.